#### Week Ending on January 25, 2024

# CITY OF SANDY SPRINGS WEEKKIN REVIEW



## **PUBLIC MEETINGS**

30
JAN
9 AM

2024 Mayor and City Council Retreat City Springs - Terrace Meeting Room More Information <u>HERE</u>

**07** FEB 2 PM ChatComm Technical Advisory Committee Meeting

More Information <u>HERE</u>



City Council Meeting City Springs - Studio Theatre More Information <u>HERE</u>

**07 FEB** 6 PM Board of Appeals Meeting CANCELLED



## **COMMUNITY EVENTS**

01
FEB
6 PM

JUN

**5 PM** 

Artist DAKORO Edwards' Exhibit City Hall - Main Lobby More Information <u>HERE</u> Juneteenth Celebration

City Green More Information to Follow

APR TBD
27

SEP

TBD

More Information <u>HERE</u> Blue Stone Arts and Music Festival City Springs

**Sandy Springs Lantern Parade** 

**Morgan Falls Overlook Park** 

More Information <u>HERE</u>



## **TICKETED EVENTS**



Paint Like Bob Ross! Hammond Park More Information <u>HERE</u> Isn't It Romantic? City Springs - Studio Theatre More Information <u>HERE</u>



Daddy Daughter Dance - SOLD OUT! City Springs - Studio Theatre More Information <u>HERE</u>



Paint Like Bob Ross! Hammond Park More Information HERE



# CUSTOMER SERVICE AND CITIZEN ENGAGEMENT CITY CLERK'S OFFICE



86.81%

#### **PUBLIC SAFETY** SANDY SPRINGS POLICE DEPARTMENT 2,355 FOR SERVICE CALLS 680 67 **CITIZEN INITIATED OFFICER INITIATED** 362 305 198 64 61 77 20 4 ACCIDENTS TRAFFIC REPORTS ARRESTS WANTED ALARM **FALSE CITATIONS SUMMONS** STOPS PERSONS CALLS ALARMS ISSUED LOCATED 2

#### NORTH DISTRICT

- Reported 2 entering auto incidents
   2 vehicles were entered with force
- Reported 1 burglary incident
   1 business was entered with force
- Reported 1 attempted robbery by snatch incident
  - Clerk (victim) stated two individuals entered the store wearing masks and asking about vapes. When the clerk requested ID, one individual went behind the counter and attempted to grab various products. The clerk was able to fend off the robber and both individuals departed the store. SSPD units located the individuals, who were juveniles, and turned them over to their guardians.

#### SOUTH DISTRICT

- Reported 5 entering auto incidents
  - 3 vehicles were entered with force
    - 2 vehicles were entered with force during the same incident
  - 3 unsecured vehicles were entered
- Significant event
  - GSP and Cobb County Police Department pursued the driver of a stolen vehicle into the City of Sandy Springs and the driver eventually crashed into a utility pole on Mount Vernon Highway just west of Powers Ferry Road. The driver fled on foot. GSP conducted the investigation.

#### **COMMUNITY AFFAIRS**

• Conducted a CRASE Presentation with EyeSouth Partners to discuss an office safety plan

#### **SPECIAL OPERATIONS HIGHLIGHTS**

- SCU arrested a wanted person out of Sandy Springs for aggravated assault/sexual battery and a wanted person out of an adjacent jurisdiction for burglary
- SCU recovered a stolen vehicle
- SCU assisted Patrol and CID with attempting to locate specific suspects
- SCU assisted another unit with a drug investigation which led to a pursuit and search warrant
- SCU, Traffic Unit, and K-9 officers assisted GSP with their follow-up investigation concerning a pursuit and hit and run motor vehicle accident
- Traffic Unit had 11 arrests for various traffic violations
- K-9 officers assisted various units with conducting investigations in drug-related cases
- K-9 officer arrested a driver for no insurance

#### **VOLUNTEER UNIT**

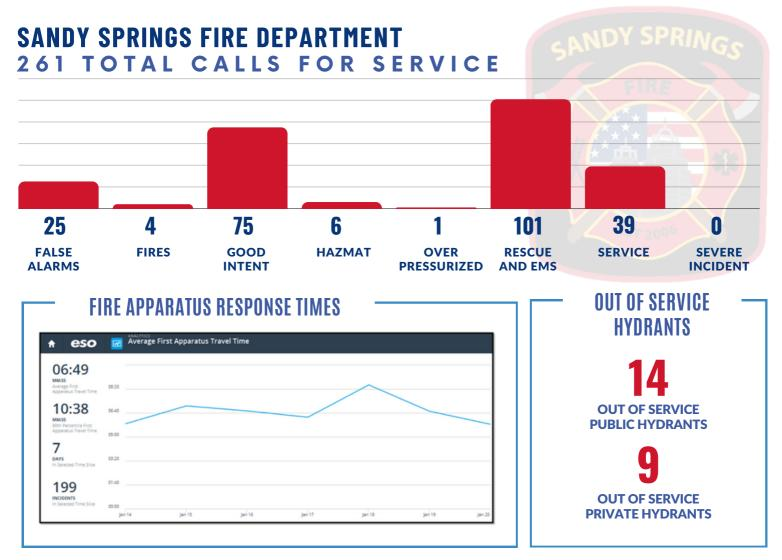
The VIP and COP units reported 156 total volunteer hours. The COP hours composed of 11 patrol shifts. Additionally, the COP units conducted 19 house checks, 101 business checks, issued 21 handicap parking citations, and assisted officers on 10 traffic related incidents. Volunteers assisted with the Citizens on Patrol Academy Class.



## SSPD CITIZENS' POLICE ACADEMY FEBRUARY 20, 2024 - 6 P.M.

We are pleased to announce that SSPD is accepting applications for our Citizens' Police Academy #038 that will begin on Tuesday, February 20th, 2024.

If you are interested in participating, please email Sgt. Stafford at mstafford@sandyspringsga.gov



## FIRE MARSHAL/COMMUNITY RISK REDUCTION

FIRE INVESTIGATION PLAN REVIEW INSPECTIONS 2 VIOLATIONS 8 CITATIONS 127

11 2

## AMR RESPONSE - 194 TOTAL CALLS

ALPHA CALLS: 63 (NON-EMERGENCY) COMPLIANCE 95% (PRIOR TO EXCEPTIONS) BRAVO-ECHO CALLS: 131 (EMERGENCY) COMPLIANCE 76% (PRIOR TO EXCEPTIONS)

## SIGNIFICANT EVENTS

Fire units responded to the following reported incidents:

- A structure fire in 400 block of Heards Ferry Road. Personnel observed moderate smoke showing from the roof. Personnel entered the structure and found fire involvement on the first floor HVAC closet and attic storage closet. The fire was extinguished. Personnel performed salvage and overhaul. The Fire Marshal's Office was contacted to conduct an investigation.
- A gas leak in the 270 block of Mount Vernon Cove. Personnel found that a stove top burner was on without being lit. Power to the burner was secured. No hazards were found. Ventilation was performed.
- A cooking fire in the 100 block of Wedgewood Way. Personnel were advised of an oven fire. The fire was extinguished and ventilation was performed. All hazards were removed.
- An arcing fire in the 80 block of Wing Mill Road. Personnel found light smoke conditions in the basement coming from a shorted power supply box. Power to structure was secured and Georgia Power was notified.
- An arcing fire in the 290 block of Winding River Drive. Personnel observed an electrical odor coming from a shorted dryer circuit. Power to the dryer was secured. No hazards were found.

## **COMMUNITY AFFAIRS**

## **4 EVENTS WITH 185** PARTICIPANTS

· Car Seat Inspection, Fire Safety Education, Fire Warden Training, Birthday Party

## FIRE CORPS



- Working Incidents
- Training
- Spec Ops Maintenance
- Administrative Tasks

**UPDATED PROJECTS** 

## **OPERATIONS**

 Training was completed for multi-company drills

## ADMINISTRATION

- Nine Fire Department personnel attending the City of Sandy Springs sponsored Project Management classes.
- Completed Section Chief of Training interviews

# TRANSPORTATION ACCESSIBILITY AND **COMMUNITY APPEARANCE**

## TSPLOST

#### TS105 - Roswell Road at Grogans Ferry Road

- Current Phase: Design
- Status: Site maintenance with contractor ongoing. GDOT permitting complete. Bid document preparation underway.
- Upcoming: Bid and award project.

#### TS106 - Northside Drive at Riverview/Old Powers Ferry

- Current Phase: Construction
- Status: Northside Drive, Riverview and Old Powers Ferry open to traffic. Intersection is now on roundabout alignment. Final paving (weather permitting), power to lighting and punch list work is underway.
- Upcoming: Complete punch list items.

#### TS108 - Roswell Road at Dalrymple Road

- Current Phase: Final Design/ROW Status: Notice to Proceed 1/22/20224. Construction commencing..
- Upcoming: Commence construction and utility relocations.

#### TS111 - Spalding Drive at Pitts Road

- Current Phase: Construction
- Status: Notice to Proceed given to contractor 8/28/23. Pitts Road retaining wall, sidewalk and road widening underway. Spalding Dr grading underway. Gas line relocations underway. GA Power pole relocations completé. Comcast relocation underway.
- Upcoming: Utility relocations, storm drainage installation.

#### TS131 - Peachtree Dunwoody Bike/Pedestrian Trail

- Current Phase: Design
- Status: NTP given to design consultant 1/18/2024. .
- Upcoming: Concept Design. Begin survey activities in February.

<ul> <li>TS191 - Mt. Vernon Highway at Johnson Ferry Road Improvements</li> <li>Current Phase: Construction</li> <li>Status: Final ROW acquisition complete. Construction award to Vertical Earth approved by Mayor and Council 12/19/23. Contract execution underway. Utility relocation Notice to Proceed given 1/8/2024.</li> <li>Upcoming: Start utility relocations. Begin construction.</li> </ul>
<ul> <li>TS192 - Mt. Vernon Highway Multimodal Improvement</li> <li>Current Phase: Construction</li> <li>Status: Award recommendation in development. Funding options under review. Coordination with PCID ongoing. PCID Board approved additional construction funding on 1/24/2024.</li> <li>Upcoming: Georgia Power finalizing easements to commence relocations. Award recommendation and begin construction.</li> </ul>
<ul> <li>S2193 - Hammond Drive Corridor</li> <li>Current Phase: Design</li> <li>Status: Design progressing to Final Design. Initial ROW plans reviewed and comments provided to consultant. ROW preliminary estimate underway.</li> <li>Upcoming: Complete right-of-way plans and begin staking.</li> </ul>
<ul> <li>T0060-S2121 - SR 400 Multi-Use Path</li> <li>Current Phase: Final Design/ROW/Utilities</li> <li>Status: Preparing to advertise for Construction bidding. Received GDOT NTP to Advertise on 1/9/2024. Advertisement scheduled for 01/31/2024.</li> <li>Upcoming: Construction bidding early 2024.</li> </ul>
<ul> <li>S2101 - Ring A ITS Design</li> <li>Current Phase: Design</li> <li>Status: 60% Splicing Follow-Up Meeting scheduled. Second submittal sent to utilities.</li> <li>Upcoming: Final plans.</li> </ul>
<ul> <li>S2132 - Bridge Program</li> <li>Current Phase: Design</li> <li>Status: Scoping study completed. Preferred bridge alternative selected. Final edits underway and submission to City expected this week.</li> <li>Upcoming: COSS approval of final scoping study report.</li> </ul>
<ul> <li>S2161 - Windsor Parkway Sidewalk Gap fills</li> <li>Current Phase: Design</li> <li>Status: Stormwater scope recommendations approved with design contract change order now completed. Concept design underway.</li> <li>Upcoming: Concept design.</li> </ul>
<ul> <li>S2164 - Evergreen Drive Sidewalk (Existing Sidewalk at Greenwood Close to Peachtree Dunwoody Road)</li> <li>Current Phase: Design</li> <li>Status: 60% comments provided. Consultant is revising plans to address comments.</li> <li>Upcoming: Final design.</li> </ul>
<ul> <li>S2177 - Powers Ferry Road Sidewalk (New Northside Drive to 6201 Powers Ferry Road)</li> <li>Current Phase: Construction</li> <li>Status: Construction bidding underway.</li> <li>Upcoming: Pre-bid conference scheduled for 1/17/2024.</li> </ul>
<ul> <li>S2186 - Mt. Paran Road and Powers Ferry Road Sidewalk (Rebel Trail to Carol Lane)</li> <li>Current Phase: Design</li> <li>Status: Preliminary plans and right of way plans received and under review. Utility conflict coordination underway.</li> <li>Upcoming: Complete right of way plans and start right of way coordination.</li> </ul>

#### T2205 - Roswell Road/SR 9 at Fulton Government Center Mid-block

- Current Phase: Construction
- Status: Construction bidding advertised on 12/6/23. Pre-bid conference held 12/19/2023. Bid opening 1/16/2024.
- Úpcoming: Award recommendation and begin construction.

## CAPITAL IMPROVEMENT PROGRAM (CIP)

#### Capital Sidewalk Program

- Current Phase: Design
  Status: <u>https://www.sandyspringsga.gov/sidewalks</u>. Plan update was adopted by Council on 1/16/2024.
- Upcoming: Segments that have been added to the Sidewalk Network Master Plan will be eligible for consideration for future funding of the program.

#### T0019 - MARTA Roswell Road Streetscapes (City Limit to I - 285. West Side - City Limit to Long Island Drive)

- Current Phase: Design
- Status: Concept Plan completed and can be found here: https://www.sandyspringsga.gov/plans-and-studies. City staff reviewing preliminary plans updated per field review.
- Upcoming: Utility coordination and permitting.

#### T0033-7 - CDBG Roswell Road Streetscape Phase 2 - Lake Placid Drive to Northwood Drive

- Current Phase: ROW/Utilities
- Status: Right of Way acquisition underway with 1 of 3 parcels obtained.
- Upcoming: Georgia Power scheduling advance utility relocations. Complete right of way acquisition. Construction bidding.

### T0033 - 8 - CDBG Long Island Drive Sidewalk Project

- Current Phase: Design Procurement
- Status: RFP advertised with no proposals received. Reviewing proposal options.
- Upcoming: Readvertise.

#### T0033 - 9 - CDBG Northwood Drive Sidewalk Project

- Current Phase: Design Procurement
- Status: RFP advertised. No proposals received.
- Upcoming: Readvertise.

#### T0033 - 10 CDBG Hope Road Sidewalk Project

- Current Phase: Design Procurement
- Status: RFP advertised. No proposals received.
- Upcoming: Readvertise.

#### T0035 - Chattahoochee River Bicycle and Pedestrian Bridge (City of Roswell)

- Current Phase: ROW/Utility
- Status: Project update meeting held with GDOT, ARC and City of Roswell 11/15/23. GDOT coordinating schedule updates.
- Upcoming: Agreement revisions as needed. Coordinating with stakeholders.

#### S2104 - Boylston Drive and Hammond Drive Intersection Improvement

- Current Phase: ROW/Utility
- Status: Right of Way acquisition underway with 2 of 7 parcels obtained. Ongoing coordination with GA Power regarding required pole relocations.
- Upcoming: Permitting. Utility coordination. Advertise for construction bids. Developing grant application to support project funding. Advertise for construction bids.

#### T0066 - Holcomb Bridge Road at Spalding Drive (Administered/Sponsored by Gwinnett County)

- Current Phase: Construction
- Status: GDOT has readvertised for construction bids and is currently reviewing new bids. Construction bids remain significantly higher.
- Upcoming: Construction award.

<ul> <li>T0069 - Peachtree Dunwoody-Windsor Parkway (Glenridge Connector to Roswell Road) Fiber Connection</li> <li>Current Phase: Construction</li> <li>Status: Construction contract award approved by MCC on 12/5/23. Preconstruction meeting with contractor.</li> <li>Upcoming: Notice to proceed to contractor.</li> </ul>
<ul> <li>S2105 - Roswell Road North End Boulevard (continuation of T-0071)</li> <li>Current Phase: Design Procurement</li> <li>Status: GDOT Project Framework Agreement for PE funds approved by Council in 6/20/2023 Meeting. Design currently in acquisition with staff reviewing consultant RFP responses.</li> <li>Upcoming: Make design consultant award recommendation.</li> </ul>
<ul> <li>TS172 - Brandon Mill Road Sidewalk (Lost Forrest Drive to Brandon Ridge Drive)</li> <li>Current Phase:Utility Relocations</li> <li>Status: Right of way acquisition complete. GA Power pole relocations have begun.</li> <li>Upcoming: Complete advance utility relocations. Construction bidding planned to begin April 2024.</li> </ul>
<ul> <li>T2001 - GA 400 Bridge Enhancements (Roberts Drive, Pitts Road, Spalding Drive)</li> <li>Current Phase: Construction (GDOT)</li> <li>Status: Roberts Drive has been reopened to through traffic on new bridge 12/22/2023. GDOT closed Pitts Road Bridge with detour 6/12/2023.</li> <li>Upcoming: Continue construction coordination with GDOT.</li> </ul>
<ul> <li>S2131 - I-285 Bridge Enhancements (Mt. Vernon Highway Bridge to be replaced)</li> <li>Current Phase: Construction (GDOT)</li> <li>Status: New bridge under construction. GDOT indicates new bridge now scheduled to open to traffic April 2024.</li> <li>Upcoming: Bridge construction.</li> </ul>
<ul> <li>T2208 - MARTA Peachtree-Dunwoody at Lake Hearn Improvements</li> <li>Current Phase: Design/Survey</li> <li>Status: Survey work continues. Initial concept plan review 10/11/2023 with feedback to consultant team.</li> <li>Upcoming: Concept plan development.</li> </ul>
<ul> <li>S2163 - Northland Drive Sidewalk (Landmark Drive to Existing sidewalk at Northland Ridge Trail)</li> <li>Current Phase: Design</li> <li>Status: Preliminary Design ongoing. Right of way coordination underway. Utility coordination underway. Reviewing encroachment agreement with Colonial Pipeline.</li> <li>Upcoming: Permitting.</li> </ul>
<ul> <li>S2165 - Riverside Sidewalk (South of 285 to Mt. Vernon Highway)</li> <li>Current Phase: Design</li> <li>Status: Concept design underway. Concept review meeting held with Design Consultant.</li> <li>Upcoming: Continue Concept Design and Utility coordination.</li> </ul>
<ul> <li>S2167 - Mt. Vernon Highway Sidewalk (Glen Errol Road to Existing Sidewalk at 500 Mt. Vernon Highway)</li> <li>Current Phase: Construction</li> <li>Status: Construction underway.</li> <li>Upcoming: Complete tree removal and clearing.</li> </ul>
<ul> <li>S2168 - Hilderbrand Drive Sidewalk Police Gym to Roswell Road (both sides)</li> <li>Current Phase: Design</li> <li>Status: Preliminary design underway. Georgia Power Company reviewing draft easement agreement. Reviewing GA Power provided pedestrian lighting agreement.</li> <li>Upcoming: Utility coordination. Permitting.</li> </ul>
<ul> <li>S2170 - Mt. Vernon Highway Sidewalk (Existing sidewalk at DeClaire Court to Long Island Drive)</li> <li>Current Phase: Construction</li> <li>Status: Design and Utility coordination completed. Quotes have been received from construction contractors.</li> <li>Upcoming: Review bids and award construction contract.</li> </ul>

<ul> <li>S2172 - Glenridge Drive Sidewalk (Existing sidewalk - Canopy Drive to Glenridge Close Court)</li> <li>Current Phase: Design</li> </ul>
<ul> <li>Status: Right of way acquisitions with adjacent property development plans under review. Utility coordination</li> </ul>
underway. Agreement with GA Power for pedestrian lights completed.
Upcoming: Continue coordinating with property owner and other departments regarding adjacent property
development plans.
<ul> <li>S2175 - Trowbridge Road Sidewalk (Spalding Trail to Trowbridge Lake Drive)</li> <li>Current Phase: Construction</li> </ul>
<ul> <li>Status: Site clearing in advance of construction completed. Permitting completed. Site meeting held with</li> </ul>
contractor.
<ul> <li>Upcoming: Construction to begin in February.</li> </ul>
S2179 - Spalding Drive Sidewalk (Nesbit Ferry to Spalding Lake Court)
Current Phase: Design
Status: Concept design nearing completion. Utility coordination underway.
Upcoming: Preliminary design and permitting.
<ul> <li>S2184 - Jett Ferry Road/Spalding Drive Sidewalk (Jett Ferry Court to Dunvegan Close)</li> <li>Current Phase: Design</li> </ul>
Status: Concept design complete. Utility coordination underway. Speed study for mid-block pedestrian
crossing completed this week.
Upcoming: Continue preliminary design.
S2185 - Lake Forrest Drive Sidewalk (Westside of road – Mt. Paran Road to City Limits)
<ul> <li>Current Phase: Design</li> <li>Status: Site survey completed. Concept design underway. Utility coordination underway.</li> </ul>
<ul> <li>Upcoming: Preliminary design. Advancing portions of the project to permitting and final design.</li> </ul>
S2188-3 - Glenridge Drive Sidewalk Gap Fill at Messina Way
Current Phase: Construction
Status: Site meeting held with contractor.
<ul> <li>Upcoming: Construction scheduled to begin in February.</li> </ul>
S2188-4 - Windsor Parkway Sidewalk at Peachtree Dunwoody Road
Current Phase: Design     Status: Concernt Design
<ul> <li>Status: Concept Design complete. Utility coordination underway. Permitting complete.</li> <li>Upcoming: Advertise for construction bids.</li> </ul>
<ul> <li>S2188-5 - River Exchange Drive Sidewalk from Spalding Drive to Park Entrance</li> <li>Current Phase: Design</li> </ul>
<ul> <li>Status: Concept Design complete. Utility coordination underway. Permitting complete.</li> </ul>
Upcoming: Advertise for construction bids.
S2123-1 - Roberts Drive Sidepath Scoping Study
Current Phase: Scoping
<ul> <li>Status: Study underway. Council approved change order to add scoping alternatives.</li> <li>Upcoming: Complete scoping study with updated alternatives analysis.</li> </ul>
opeening. complete seeping stody with operated alternatives analysis.
T2305 - High Point Poad Podestrian Crossing Design
<ul> <li>T2305 - High Point Road Pedestrian Crossing – Design</li> <li>Current Phase: Design</li> </ul>
Status: Permitting is complete. Preparing construction bid package.
Upcoming: Advertise for construction bids.
S2103 - Peachtree Dunwoody Road/Johnson Ferry Road Intersection Improvements – Scoping Study
Current Phase: Scoping Study     Status Study and comments given to design consultant
<ul> <li>Status: Study underway. Review of initial submittals underway and comments given to design consultant. Updates now in review.</li> </ul>
<ul> <li>Upcoming: Complete scoping study.</li> </ul>

#### S2122 - Glenridge Sidepath Design

- Current Phase: Design Procurement
- Status: RFP advertised for design with proposals received 11/3/23. Preparing design consultant contract
  award recommendation.
- Upcoming: Execute contract and begin design.

#### T2403 - Long Island Drive at Mt. Vernon Highway Intersection

- Current Phase: Design
- Status: Design consultant contract approved. Kick-off meeting held with consultant. Field data collection ongoing this week.
- Upcoming: Update concept plan. Coordinate plan updates with adjacent properties.

#### T2404 - Morgan Falls Road Pedestrian Lighting (Roswell Road to Overlook Park)

- Current Phase: Design
- Status: Reviewing GA Power agreement for pedestrian lighting.
- Upcoming: Complete pedestrian lighting agreement.

#### T2405 - Lake Forrest Drive at Allen Road Intersection

- Current Phase: Design
- Status: Study consultant has prepared a Concept that was presented at a Public Open House held 9/21/23. Reviewing comments. Design consultant contract approved by City Council. Kick-off meeting held with consultant.
- Upcoming: Update concept plan. Coordinate plan updates with adjacent properties.

## TRANSPORTATION AND TRAFFIC

#### T2205 - Abernathy Road at Roswell Road/SR 9 Intersection Safety Project

- Current Phase: Study
- Status: The consultant has prepared the analysis for review.
- Upcoming: Complete Study.

#### T9600 - Traffic Calming

- Current Phase: Study
  Status: Continue traffic calming coordination with: Huntcliff and Jett Road neighborhoods. Continue coordination with Jett Road neighbors regarding traffic calming petition. Undertaking traffic calming study for
- Hope Road.
  Upcoming: Continue traffic calming coordination. Advance traffic calming study for Hope Road in January 2024.

#### T9520 - Public Safety Building Fiber Project

- Current Phase: Construction
- Status: The City issued the Notice to Proceed the week of June 19 and construction work is underway. Change
  Order 1 was approved October 3 for rock drilling. Contractor has installed conduit, pull boxes and fiber hub
  cabinet.
- Upcoming: Continue project construction. Project completion is scheduled for February 2024.

#### T9500-23-2 - Signal Analysis, ADA Upgrades, and Signal Plans for 5 Intersections: Dunwoody Place/Hope; SR 9/Northridge; SR9/Trowbridge/ Hammond/Lake Forrest; Hammond/Sandy Springs Circle

- Current Phase: Design
- Status: The City issued the Notice to Proceed the week of June 19 and construction work is underway. Change
  Order 1 was approved October 3 for rock drilling. Contractor has installed conduit, pull boxes and fiber hub
  cabinet. Contractor has installed electric service.
- Upcoming: Pull fiber into conduit and undertake splicing. Project completion is scheduled for February 2024.

#### T2308 - Roswell Rd at Lake Placid Intersection

- Current Phase: Design
- Status: GDOT has approved the signal plan and permit. Staff are preparing a bid package for construction.
- Upcoming: Undertake procurement for construction.

<ul> <li>T7255 - Powers Ferry Multimodal Circle</li> <li>Current Phase: Study</li> <li>Status: Consultant has completed th</li> <li>Upcoming: Prepare initial recommendation</li> </ul>	•
<ul> <li>T2406 - Safety Action Plan</li> <li>Current Phase: Study</li> <li>Status: Council approved the consulunderway.</li> <li>Upcoming: Complete contract away</li> </ul>	tant award for RFP 24-017 on January 2, 2024. Traffic counts are rd for RFP 24-017.
Current Phase: Study	o <b>rridor Study and Transit Oriented Development Plan</b> e Dunwoody Rd Study opened on November 15 and will close on December oosal review. d recommend award.
<ul> <li>T2209 - I-285 at SR 9 Innovative Intera</li> <li>Current Phase: GDOT Project</li> <li>Status: City Council approved the M January 2, 2024.</li> <li>Upcoming: Complete execution of N</li> </ul>	emorandum of Agreement (MOA) for the local match for the project on

#### ITS Work at Johnson Ferry Road and Sandy Spring Circle )

- Current Phase: Maintenance
- Status: Project is complete.
- Upcoming: Project inspection and close out.

## TS106 - Northside Drive at Riverview/ Old Powers Ferry

## TS111 - Spalding Drive at Pitts Road





## **AFTER HOURS CALLS**

Staff received the following reports:

- 1/15/24 Signal in flash at Roswell Road and Grogans Ferry Road. Signal Contractor responded, reset signal.
- 1/16/24 Signal in flash at Roswell Road and The Prado. Signal Contractor responded, reset signal.
- 1/17/24 Request for barricades due to tree down. Sign contractor responded, set up detour.
- 1/17/24 Request for barricades due to accident and damaged power pole. Sign contractor responded, closed road.
- 1/18/24 Request for barricades at Mount Vernon Hwy and Crossroads Manor. Sign contractor responded, set up detour.

UTILITIES		STREET LIGHTING	
UTILITY PERMITS RECEIVED PERMITS ISSUED ACTIVE UTILITY PERMITS COMPLETED	7 1 280 3	REQUESTS FOR NEW STREETLIGHTING STREETLIGHT PETITIONS SENT TO RESIDENTS LEASE AGREEMENTS FOR SIGNATURES	0 0 1
SIGNALS/LIGHTS AND SIGNS —		CITY OF ATLANTA WATER	
SIGNAL/LIGHT WORK ORDERS COMPLE SIGN/TRAFFIC WORK ORDERS COMPLE		ACTIVE WATER LEAKS OUTSTANDING RESTORATION	18 30
FIELD SERVICES			
SERVICE REQUESTS RECEIVED SERVICE REQUESTS COMPLETED TREE REMOVAL SIDEWALK/CURBS	14 14 4 1	WALLS/FENCE/GUARDRAIL DEAD ANIMAL REMOVAL TRIMMING/MOWING TRASH DEBRIS	0 4 0 2

#### **T-3000 PAVEMENT MAINTENANCE**

POTHOLES/RESURFACE

• FY24 CIP LMIG Resurfacing Scheduling preconstruction meeting with contractor.

3

• Pavement Condition Index (PCI) Assessment underway with field data collection completed in October. Awaiting initial report and data.

#### **T-4000 CITY BEAUTIFICATION**

• Burdette Park project: Change order for design changes completed 12/13/2023.

#### T-7500 GUARDRAIL REPLACEMENT PROGRAM

• Work underway. Gas line relocated. Survey of property/ROW boundaries underway.

#### T-9100 FY2021 BRIDGE MAINTENANCE

• Phase II designed. Received design work for bridge 10 (Spalding Drive over Ball Mill Creek).

#### **RIGHT OF WAY MAINTENANCE**

- Mowing on I-285 and Ga SR 400 completed until April during non-growing season.
- Mowing on City primary and secondary routes returned to monthly mowing during non-growing season (October through March).
- Citywide ROW litter removal services improving in all areas.
- Street Sweeping underway with most work performed in the evenings.
- Public Works Field Superintendents surveying and marking potholes for repair. Please call our Call Center, 770-730-5600, to report potholes.

## **GA 811 MEMBERSHIP**

• The contract has been awarded.

Roadway	Litter	Mowing	Street Sweeping	Notes
Abernathy Road	A-	A-	N/A	Light litter.
Dunwoody Place	A-	N/A	N/A	Light litter.
GA-400 North of I-285 Interchange	A-	N/A	N/A	Light litter.
GA-400 North of I-285 - between interchange	A-	N/A	N/A	Light litter.
GA-400 South of I-285 Interchange	A-	A-	N/A	Light litter.
GA-400 South of I-285 - between interchange	A-	A-	A-	Light litter.
Hammond Dr (Roswell Rd to SR400) focused litter	A-	N/A	N/A	Light litter.
I-285 Eastbound Interchange	A-	N/A	N/A	Light Litter.
I-285 Eastbound – between Interchange	A-	A-	N/A	Light litter.
I-285 Westbound Interchange	A-	N/A	N/A	Light litter.
I-285 Westbound - between Interchange	A-	A-	N/A	Light litter.
Johnson Ferry Road	A-	A-	N/A	Light litter.
Northridge Road	A-	N/A	N/A	Light litter.
Roswell Road North	A-	A-	N/A	Light litter.
Roswell Road South	A-	A-	N/A	Light Litter.
Sandy Springs Circle	A-	N/A	N/A	Light Litter.

## **COMMUNITY APPEARANCE WEEKLY INSPECTION REPORT**

## **PLANNING AND ZONING**

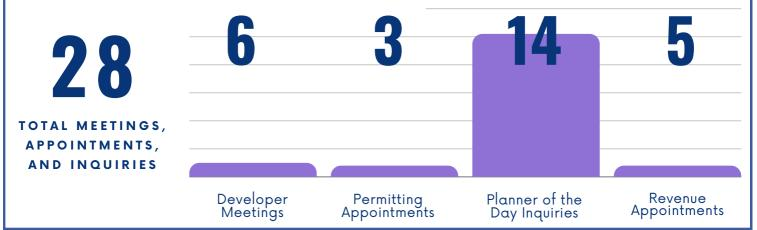
## **INSPECTIONS**

SITE INSPECTIONS	69
BUILDING INSPECTIONS	122
TREE INSPECTIONS	4

## **CODE ENFORCEMENT**

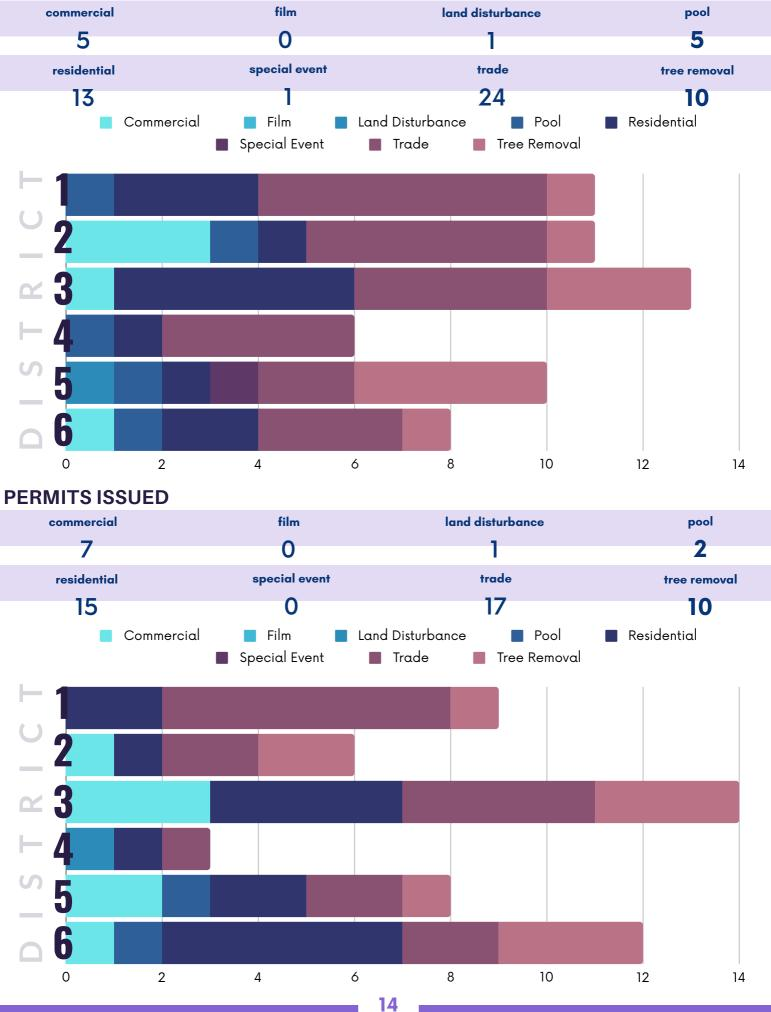
CITATIONS	0
COMPLAINTS	31
INSPECTIONS	181
NOTICE OF VIOLATION	9
RESOLUTIONS	27
SIGN REMOVAL	28
SHORT-TERM RENTALS	0
VEHICLE-RELATED USE INSPECTIONS	0
THIRD PARTY APARTMENT INSPECTION REPORTS	0
ALCOHOL LICENSE APPLICATION	0
BUSINESS LICENSES	4
VACANT PROPERTY INSPECTIONS	0

## **CUSTOMER SERVICE - COMMUNITY DEVELOPMENT**

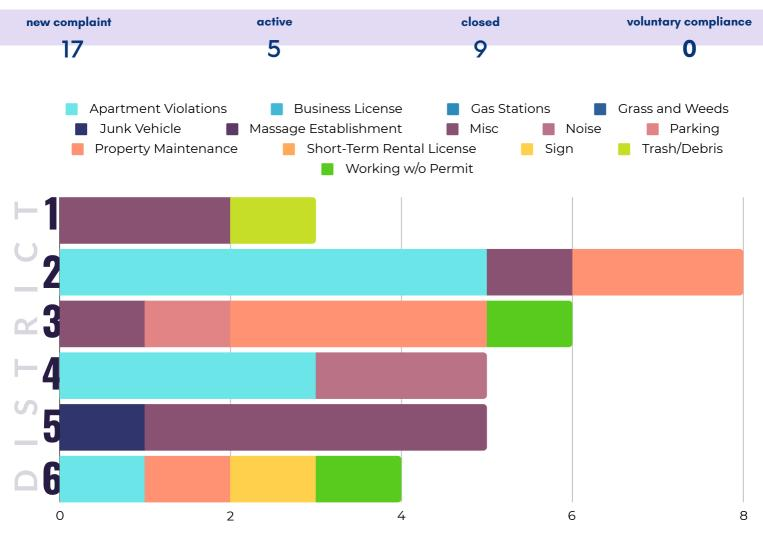


# PERMITS

## **NEW PERMIT APPLICATIONS**



# **NEW CODE CASES**



For a detailed list of new code cases and a map of the City, please visit the Week in Review online dashboard HERE

#### **CODE ENFORCEMENT EFFORTS**

District	Address	Enforcement Effort	Violation	Compliance/ Court Date
5	7700 Colquitt Road, Unit 3804	Notice of Violation	Property Maintenance	January 28
5	765 Starlight Lane	Notice of Violation	Unlicensed Motor Vehicle	January 19
5	295 Beachland Drive	Notice of Violation	Drainage	January 31
5	770 E. Northway Lane	Notice of Violation	Condition harmful to health	January 25
6	2706 Sandalwood Drive	Notice of Violation	Property Maintenance	February 1
6	8060 Adair Lane unit 2517	Notice of Violation	Property Maintenance	February 1
6	55 Northwood Drive	Apartment Sweep	Bldgs. #35-39, 26-34 and 22-25	
6	9200 Roberts Drive	Notice of Violation	Failure to schedule a Multifamily Residential Housing (MRH) class	January 23
6	6901 Glenlake Parkway	Notice of Violation	Failure to schedule a Multifamily Residential Housing (MRH) class	January 23
6	550 Abernathy	Notice of Violation	Failure to schedule a Multifamily Residential Housing (MRH) class	January 23

# **FACILITIES UPDATES**

## **FIRE STATION #5**

Construction Start: April 10, 2023 Current Contract Completion Date: June 10, 2024 Days without accident: 200, Days without lost time: 200

#### Status

- Completed Water Vault Installation

- Began Prepping Footings for Screen Wall Began Prepping Parking Lot for Permeable Pavers Began Mudding on First and Second Floor Continued Overhead Mechanical Electrical Plumbing Installation on Second Floor
- Continued Brick Veneer and Cast Stone Installation
- Continued Hollow Metal Door Installation

#### Upcoming

- Continue Brick Veneer and Cast Stone Installation Continue Mudding on First and Second Floor Continue Screen Wall Footer Installation

- Continue Hanging Hard Ceilings Continue Prep for Permeable Pavers at Mt Vernon Parking Begin Installing Glass in all Door Frames Continue Hollow Metal Door Installation

















## FLEET CENTER

Construction Start: August 21, 2023 Current Contract Completion Date: May 17, 2024 Days without accident: 120 Days without lost time: 120

#### Upcoming

- Building insulation installed.
- Electricians pulling wire.
- Sawcut control joints in the parking lot . Begin drywall finishing.
- Began installation of air handler, louvers, and exhaust fans . Received and installed overhead garage doors.
- Installing metal paneling in the shop area.
- Plumbers pulled wire throughout the building.

#### Status

- Plywood on the mezzanine is being installed.
- Continue installing exhaust fans.
- Electricians to continue to pull wire.
- Louver installation.

- Drywall install to be completed. Window glass installation. Acoustical ceiling install 80% Fire Marshall inspection
- Ceiling cover inspection





## POLICE HEADQUARTERS

Construction Start: August 21, 2023 Current Contract Completion Date: March 14, 2025

Days without accident: 132, Days without lost time: 132

#### **Status**

- Plumbing & Electrical Overhead & In-wall Rough In -Level 3
- Mechanical, Electrical & Plumbing Rough In Level 2
- Mechanical Rough In level 1 •
- Joist web member augmentation level 1,2,3
- Fireproofing basement •
- Installing Underground storm line "C" ٠
- Interior & exterior framing/sheathing •
- Interior level 2 & 3; Exterior at South elevation
- Existing concrete block wall remediation
- Excavating for detention pond area •

#### Upcoming

- Plumbing & Electrical O/H & In-wall R/I Level 3
- Mechanical, Electrical & Plumbing Rough In Level 2
- Mechanical Rough In level 1 •
- Plumbing Stack line remediation •
- Joist web member & beam augmentation level 1,2,3 Interior & exterior framing/sheathing
- •
- Exterior at South/Southeast elevation; Interior Level 2 •
- Underground Sanitary Line replacement at basement
- Setting geo-fabric, #57 stone, & perforated Corrugated Metal Pipe for detention pond.
- Chiller Tank drained via Environmental Remedies

























## **CITY PROJECTS**

District	Project Name	Current Phase	Status	Upcoming
3	Heritage Museum	Design	Programming Phase	Project on Hold
3	City Green Artificial Turf	Construction	Construction meetings	Installation begins on January 30, 2024.
6	Wayfinding Gate Way 2	Design/ Right of Way/ Construction	Spalding Road - North Entrance - will be installed this month	Installation of Spalding Drive sign. Right of Way for South Roswell Road Location
6	Wayfinding Gate Way 3	Right of Way and Installation	Continue installing Gateway 3 signs. Site Marking and Continue installation.	Installation. Refer to Dashboard for installed sign locations

## **ECONOMIC DEVELOPMENT** # NEW BUSINESS LICENSES

District	Business Name/Address	Туре	Start Date	Description
1	MEDIPRO INC	НВ	1/19/2024	OTHER COMPUTER RELATED SERVICES
1	MARCANAS VENDING LLC	HB	1/19/2024	VENDING MACHINE OPERATORS
2	CYSGODI CADW LTD CO.	СР	1/19/2024	OFFICES OF BANK HOLDING COMPANIES
5	NORTHSIDE HOSPITAL, INC/FBO/PROGRESSIVE	СР	1/19/2024	OFFICES OF PHYSICIANS (EXCEPT MENTAL HEALTH SPECIALISTS)
5	FLOW STATE CLEANING	HB	1/23/2024	JANITORIAL SERVICES
6	HAIR BY TYRA B LLC	СР	1/22/2024	BEAUTY SALONS

CP - Commercial Property, HB - Home Based Business

#### **BUSINESS SUPPORT AND DEVELOPMENT**

- 01/22/2024 Provided support to local film location scout for a TV project looking for office space in Sandy Springs.
- 01/23/2024 Checked in with Stream Realty about North River project point of contact has changed from Ben Hautt to Simon Arpiarian.

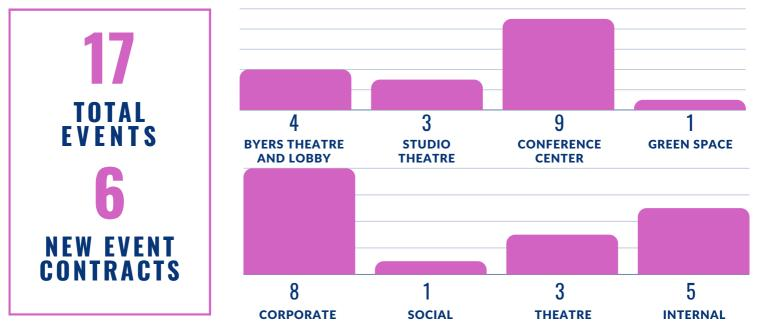
#### **PARTNERSHIP MEETINGS**

- 01/23/2024 Met with TKPR and Visit Sandy Springs to discuss ongoing PR initiatives and Dine Like a Local campaign.
- 01/23/2024 Met with Cobb County counterpart to discuss initiatives and best practices.

#### **PROJECTS AND PROGRAMS**

- Ongoing Perimeter Joint Entrepreneurship & Innovation Strategy
- Ongoing Select Sandy Springs website buildout is ongoing.

# **RECREATION AND CULTURAL ENRICHMENT** P E R F O R M I N G A R T S C E N T E R



#### HIGHLIGHTS

• Hosted the Chinese New Year Celebration in the Byers Theater. Patrons also came out to see accomplished guitarist, Jesse Cook, for a sold-out performance on the Byers stage.

#### N Λ N R KS Π Δ Т P Δ R F F H R

## PROJECTS

#### MORGAN FALLS ATHLETIC COMPLEX IMPROVEMENTS

• Project is substantially complete. A final project walk thru is scheduled next week.

#### NANCY CREEK STREAMBANK RESTORATION AT WINDSOR MEADOWS PARK

• Slope stabilization through use of large boulders arranged vertically continues. The contractor is working the area between the vehicular bridge on Windsor Parkway and the pedestrian bridge. Parking and pedestrian access to the park remains closed.

#### **SPRINGWAY TRAIL 2A**

- Trail poured on both sides of the Monterey Parkway bridge. Other sections in the area rocked and framed for future pours when conditions dry. Rough grade for trail south of the Edgewater Apartments clubhouse bridge to the rear lot has been made. This area once extended and trail poured will make connections to the boardwalk in future months. The sinkhole at the south end of the Monterey Parkway trail section has been repaired by others for Bridge Properties. Siphon systems in lieu of diesel generators needed to maintain lake levels for ease of pier drilling operations are being evaluated. The lake is at full pool as of January 23rd with an expectation of 2-4" of rain in the later part of the week. The boardwalk contractor is off site through the 28th.
- Springway Trail 2A Two-Week Lookahead
  - January 29 February 6 Pour remaining trail sections and curb on Monterey Parkway. Boardwalk work and lake level reduction resumes.
  - February 5 9 Fine grading around Monterey bridge abutments and beauty strip adjacent to the trail. Boardwalk work and lake level reduction continues.

## MAINTENANCE/LANDSCAPING

- Staff applied insecticidal soap on park camellias to remediate aphids.
- Staff took soil samples in different parks to check the health of the soil. University of Georgia Extension Agency will analyze and report findings.
- Staff removed a fallen tree from the trail at Crooked Creek Park.
- Staff removed old, rotted walkway planks into Morgan Falls Dog Park, large dog area. Graded, filled and compacted trail mix in that space.

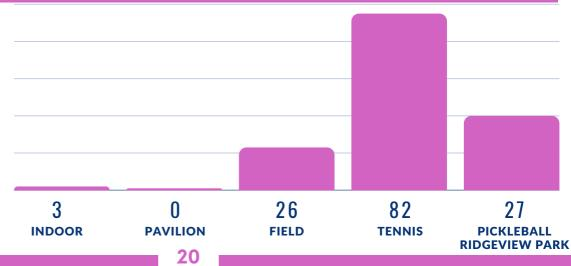
## **PAST PROGRAMMING**

- Paint Like Bob Ross <u>Kids Class!</u> had seven participants and a great time on January 20th as they painted a wintery scene.
- GRPA Basketball teams played games on Saturday and the 10 U boys lost, 12 U boys won, 14 U boys won (still undefeated), and 12 U girls played and won two games.
- After-school youth basketball 2nd and 3rd grades as well as 4th and 5th grade teams played two games each last week.

## **ONGOING/UPCOMING EVENTS**

- Winter adult volleyball league is full with eight teams. League begins Monday, 1/29 at Sandy Springs Middle School.
- Winter/Spring <u>Youth track</u> registration is open.
- <u>Daddy Daughter Dance</u> on February 3, 2024 is currently sold out.
- Superstar Dance for Teens and Adults with Disabilities on February 24, 2024.
- <u>AM Crush Hour</u> free fitness class for the Winter on Tuesday and Thursday mornings at 6:30 AM at Hammond Park Activity Building
- Contractor <u>Atlanta Sport and Social Club</u> providing adult flag football (69 participants), ultimate frisbee (37 participants), Hammond Park and adult soccer (384 participants) and kickball (76 participants) at Dunwoody Springs Elementary, and co-ed softball at Morgan Falls Athletic Complex (91 participants)
- Contractor Sandy Springs Youth Sports has opened registration for <u>baseball</u> and <u>softball</u> at Morgan Falls Athletic Complex.
- Environmental Stewardship Program
- <u>Request for Proposal</u> opened for Canoe, Kayak & Paddleboard Operations and Rentals at Overlook Park.






## SUSTAINABLE GROWTH AND ENVIRONMENTAL STEWARDSHIP S U S T A I N A B I L I T Y

- Staff met with Keep North Fulton Beautiful to discuss future projects and events, 01/16/2024.
- Two flowering cherry trees were planted at the Sandy Springs Racquet Center, 01/22/2024. (right picture)
- The Invitation to Bid documents for the Green Stormwater Infrastructure Maintenance contract is going live 01/24/2024.



## S T O R M W A T E R





Project Number	Current Phase	Status	Upcoming
600 North Harbor	Bid Phase	Phase 1 work in procurement. Bid close date February 5, 2024.	Construction programmed for FY24.
7236 Thornhill Lane	Construction		Construction completion by April 2024.
5200 Falcon Chase Lane			Construction completion by June 2024.
6775 Lisa Lane Detention	Bid Phase	Bids in review.	Contract award projected February 2024.
7140 Hunters Branch Drive	Construction	Project substantially completed. Punch list issued.	Project closeout.
Oakridge Forest Subdivision	Construction		Construction completion by January 2024.
825 Heards Ferry Road	Design	Culvert and headwall condition assessment study completed.	Design engineer procurement.

Project Number	Current Phase	Status	Upcoming
5200 Falcon Chase Lane	Bid Phase	Contract awarded. Preconstruction meeting held 1/17/2024.	Construction completion by June 2024.
6775 Lisa Lane Detention	Bid Phase	Bids in review.	Contract award projected February 2024.
7140 Hunters Branch Drive	Construction	Project substantially completed. Punch list issued.	Project closeout.
Oakridge Forest Subdivision	Construction	Construction underway.	Construction completion by January 2024.
825 Heards Ferry Road	Design	Culvert and headwall condition assessment study completed.	Design engineer procurement.
4787 Riverview Road	Design	Permitting completed. Construction easement acquisition underway.	Bid solicitation and construction planned for FY25.
5030 High Point Road	Design	Design underway. Temporary construction and permanent drainage easements required.	Bid solicitation and construction programmed for FY25.
4632 Dalmer Road	Bid Phase	Bid documents completed. Procurement in January 2024.	Construction programmed for FY24.
1025-1075 Crest Valley Drive	Bid Phase	Contract awarded. Purchase Order issued.	Construction planned to start February 2024.
2080 Spalding Drive	Design	Permanent easement acquired. Design underway.	Bid phase programmed for FY25.
255 Danbury Lane	Design	Gas main relocation required by utility company.	Construction programmed for FY24.
400 Northridge Parkway	Design	Design underway	Construction programmed for FY24.

UPDATED PROJECTS

.......

## **MORGAN FALLS DOG PARK - BEFORE AND AFTER**



## **THE SPRINGWAY TRAIL**

